

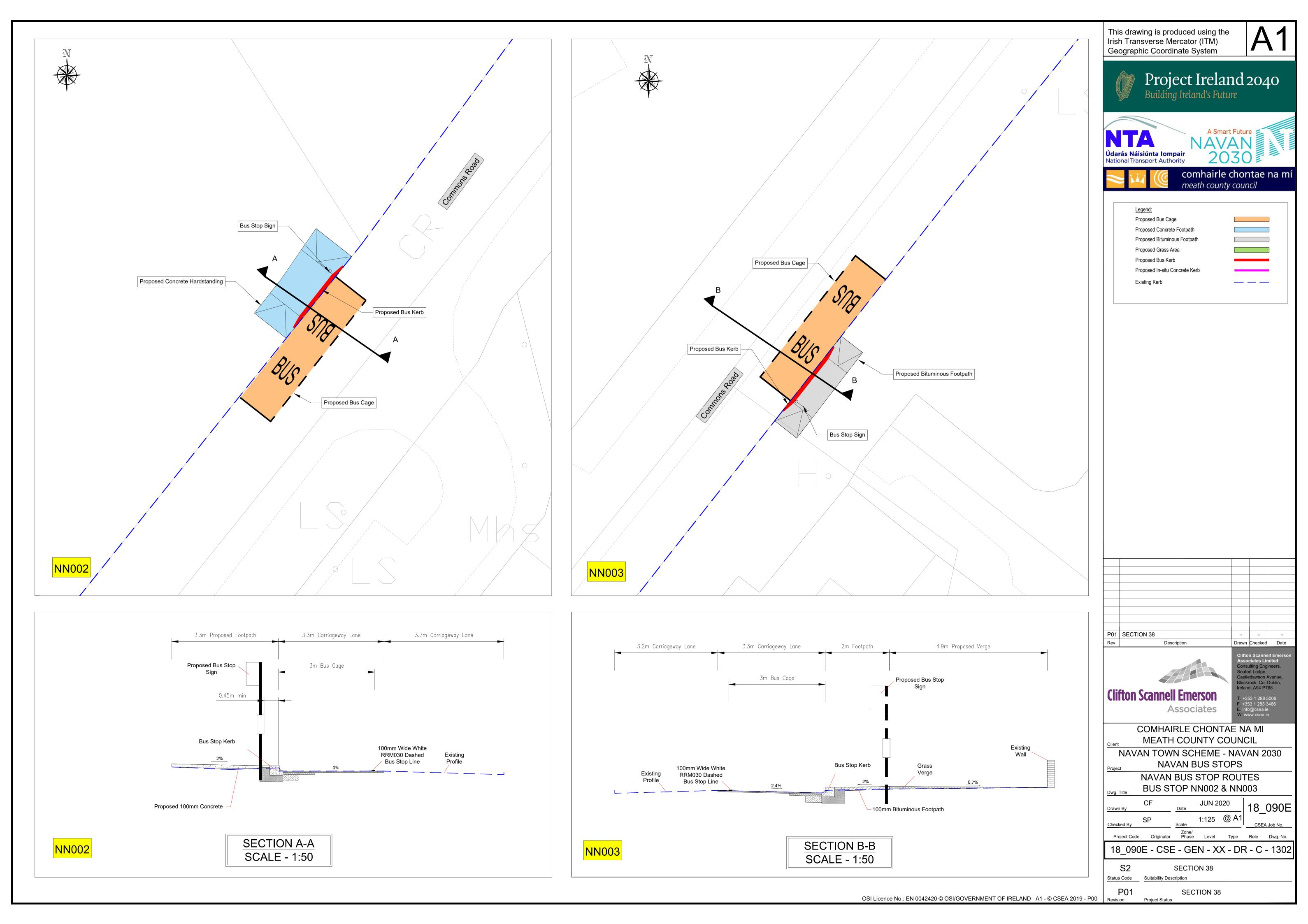
This drawing is produced using the Irish Transverse Mercator (ITM) Geographic Coordinate System Project Ireland 2040
Building Ireland's Future A Smart Future **Údarás Náisiúnta Iompair** National Transport Authority comhairle chontae na mí meath county council Proposed Bus Cage Proposed Concrete Footpath Proposed Bituminous Footpath Proposed Grass Area Proposed Bus Kerb Proposed In-situ Concrete Kerb Existing Kerb P01 SECTION 38 Drawn Checked Date Blackrock, Co. Dublin, reland, A94 P768 **Clifton Scannell Emerson** Associates COMHAIRLE CHONTAE NA MI MEATH COUNTY COUNCIL NAVAN TOWN SCHEME - NAVAN 2030 NAVAN BUS STOPS NAVAN BUS STOP ROUTES **BUS STOP NN001**

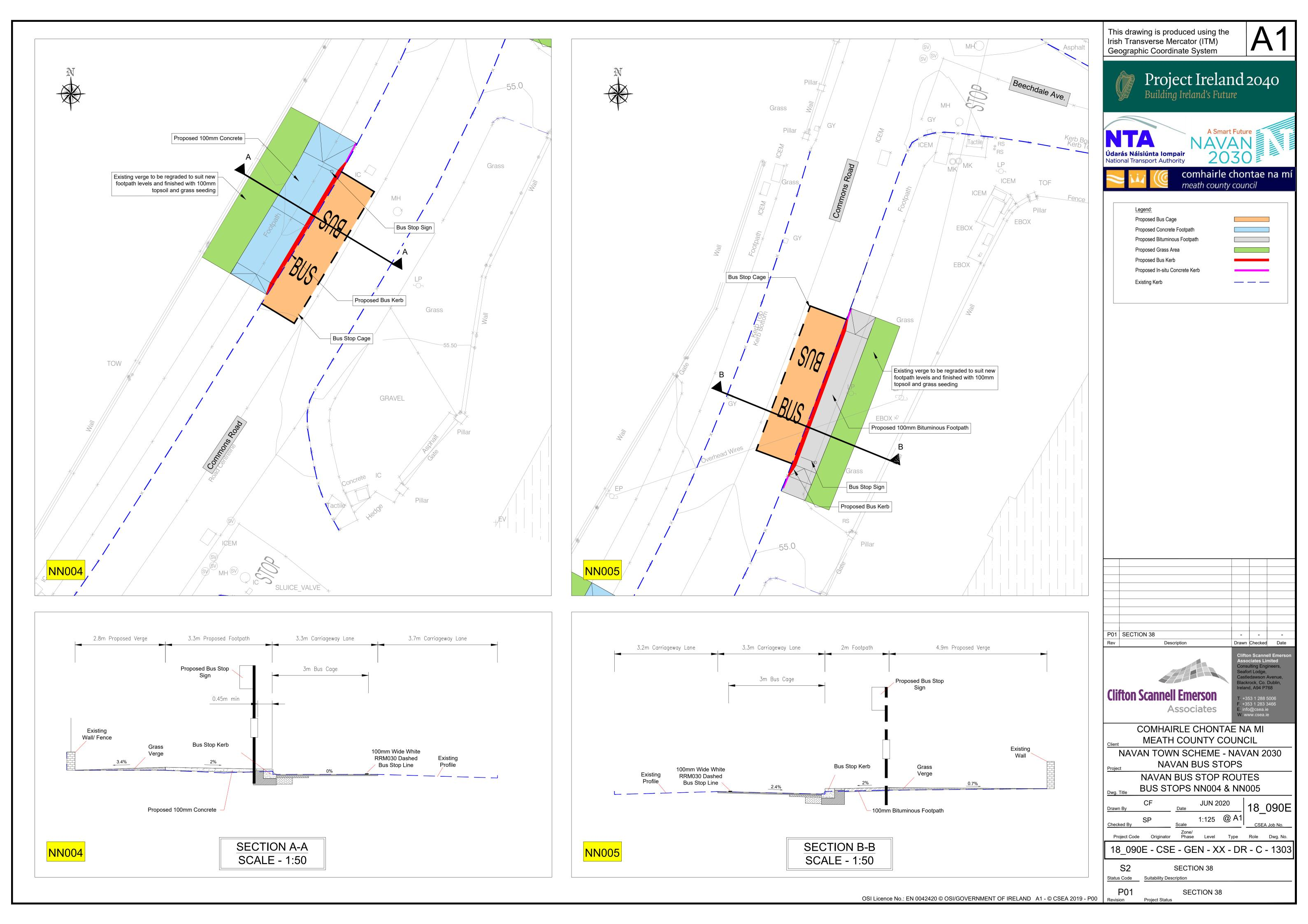
> Zone/ Project Code Originator Phase Level Type Role Dwg. No.

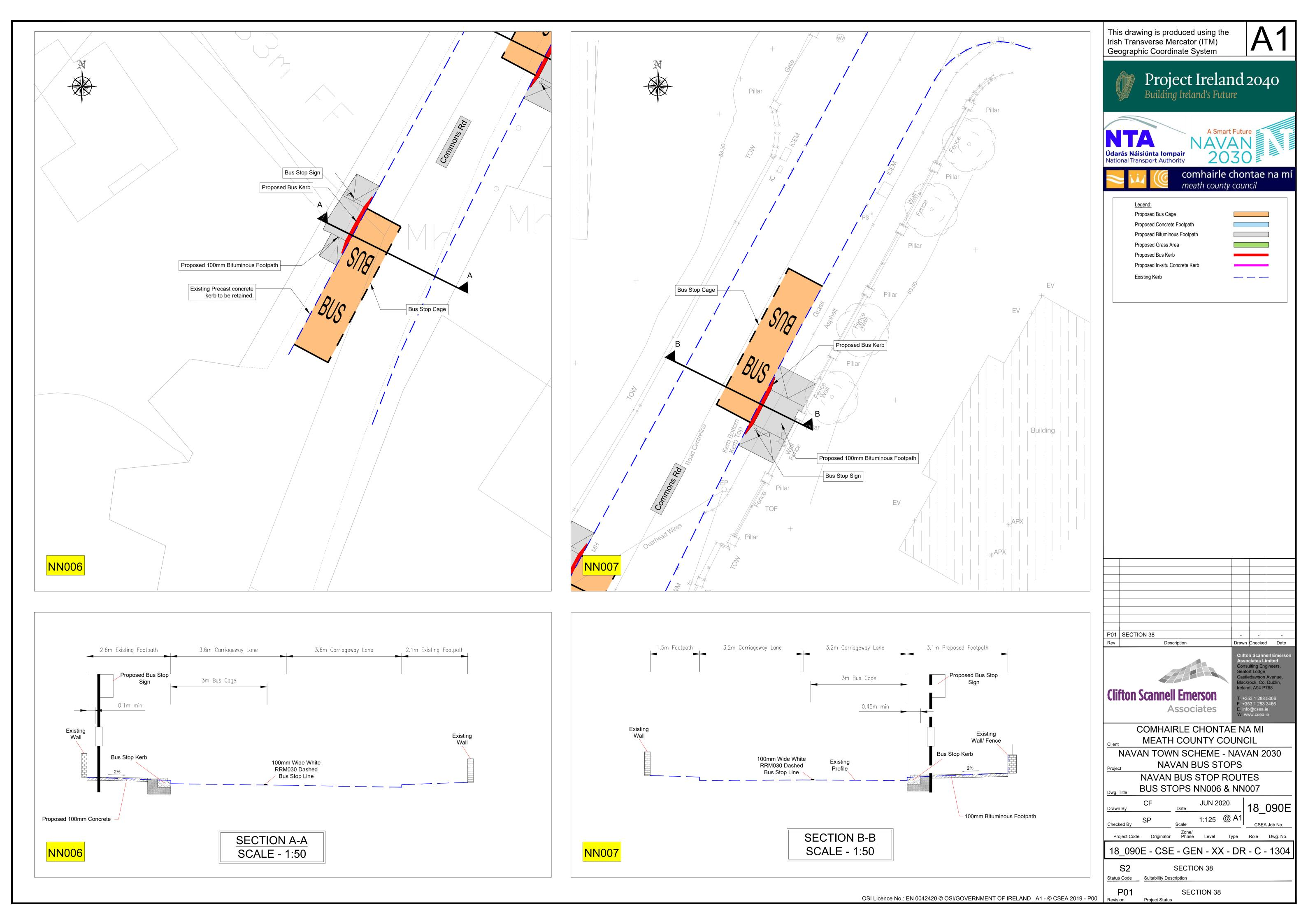
18_090E - CSE - GEN - XX - DR - C - 1301

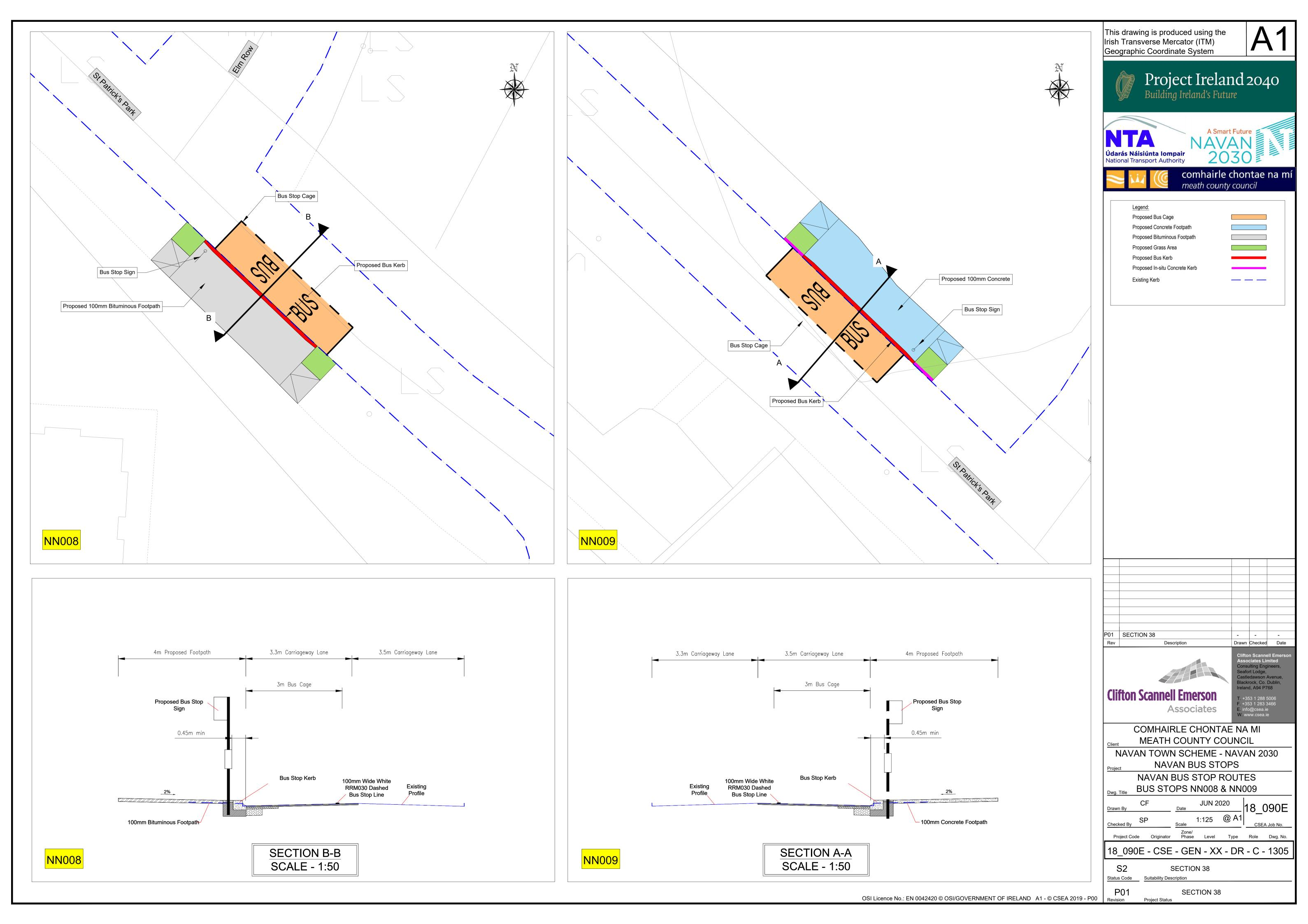
SECTION 38

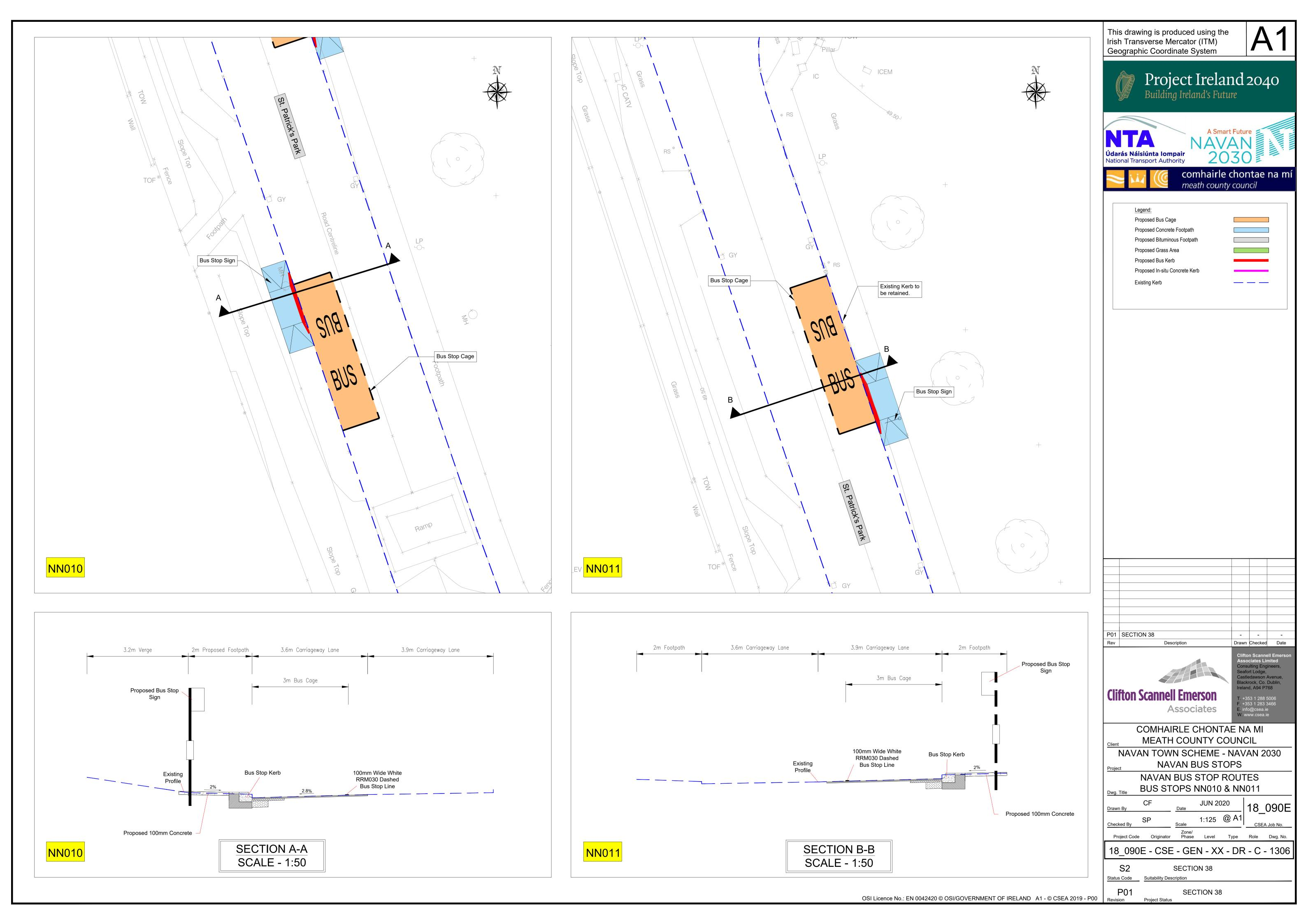
SECTION 38

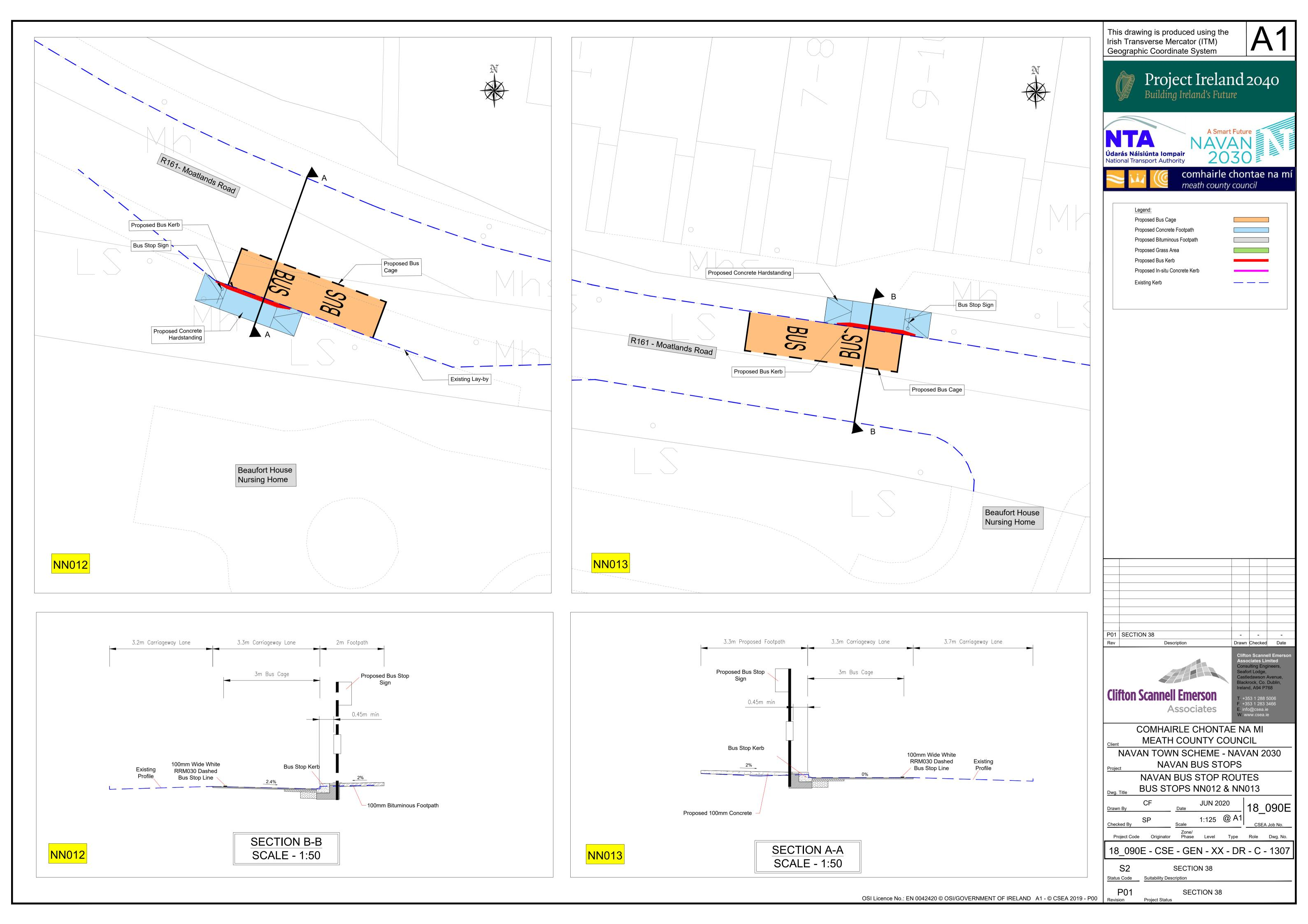


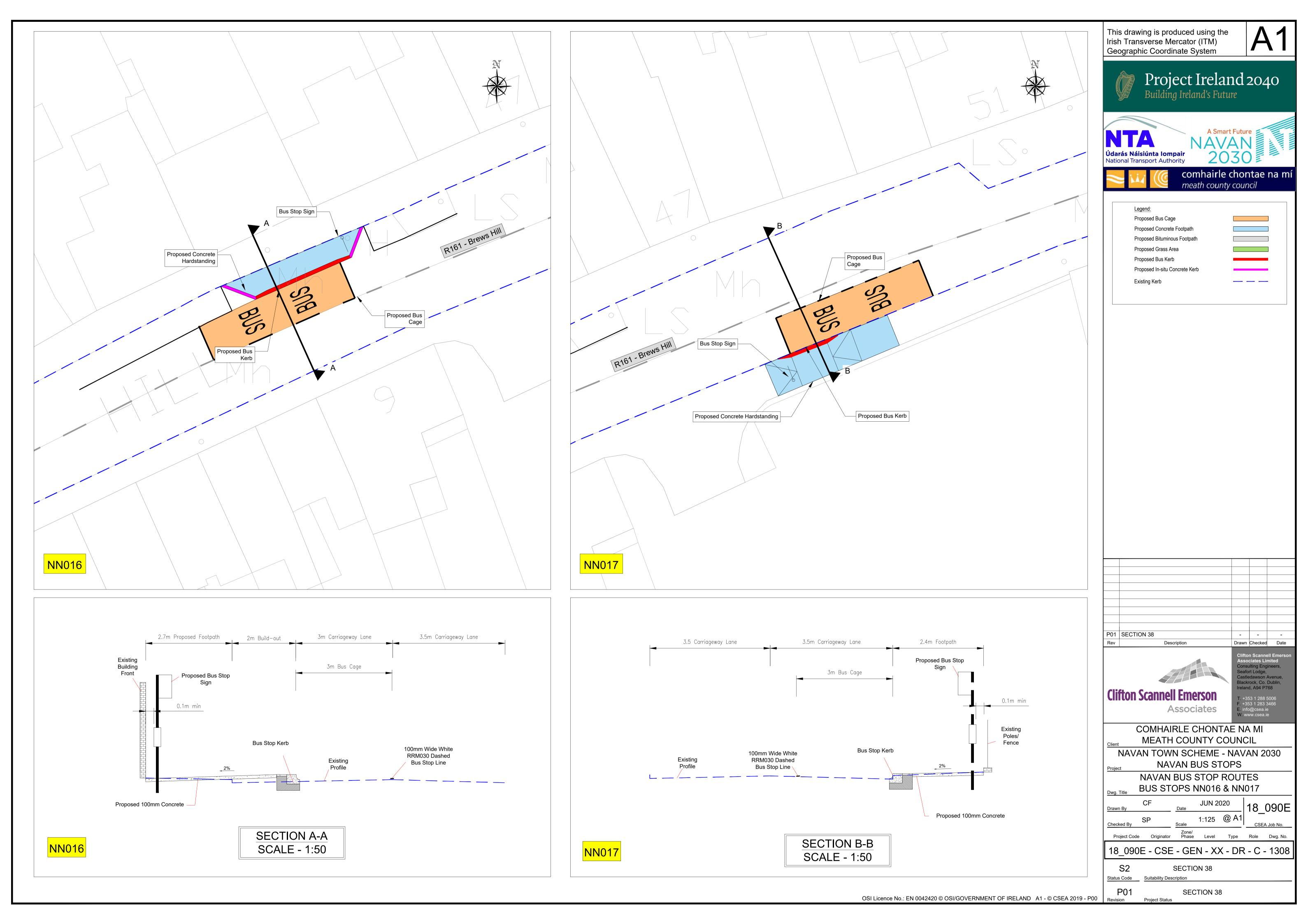


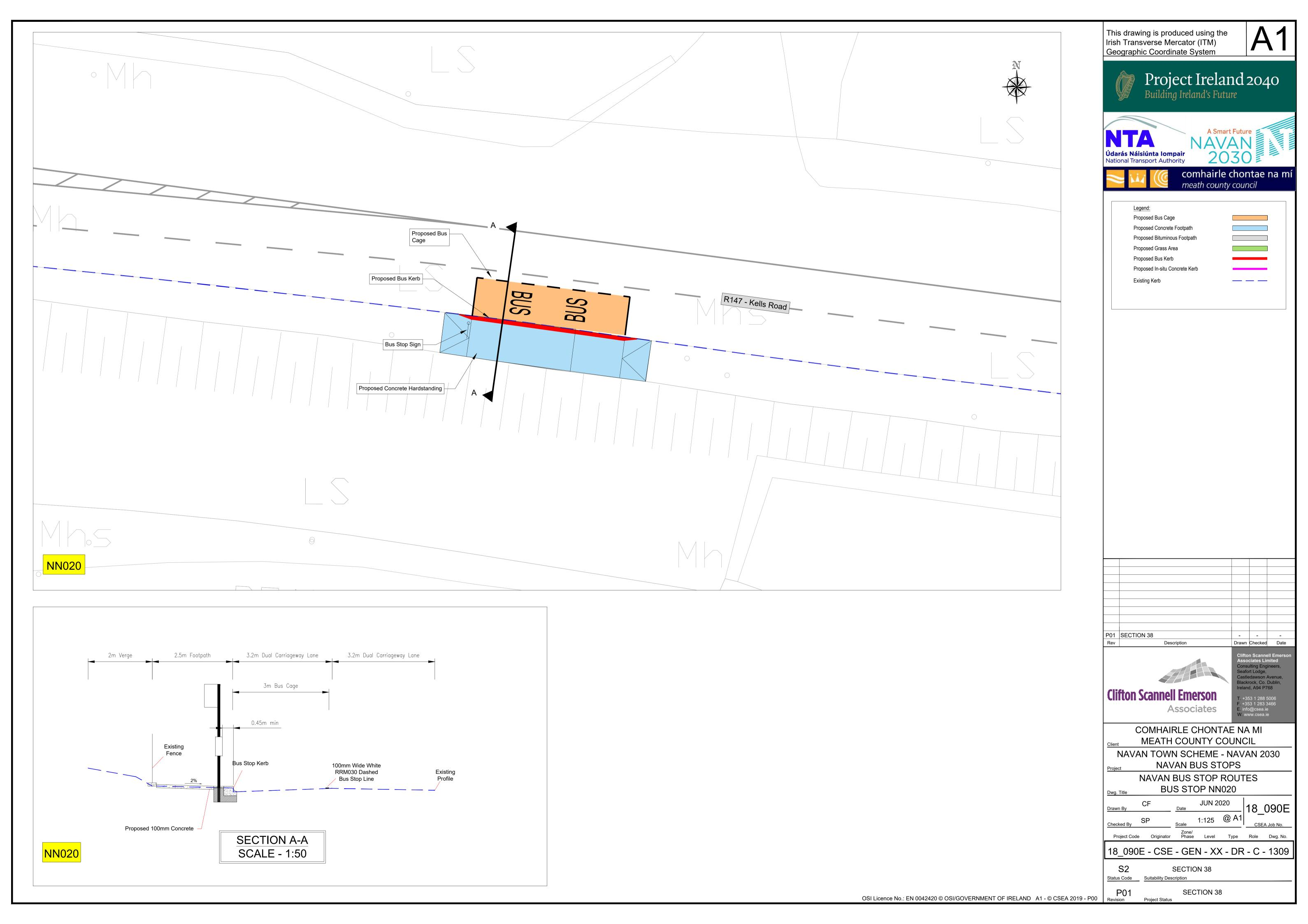


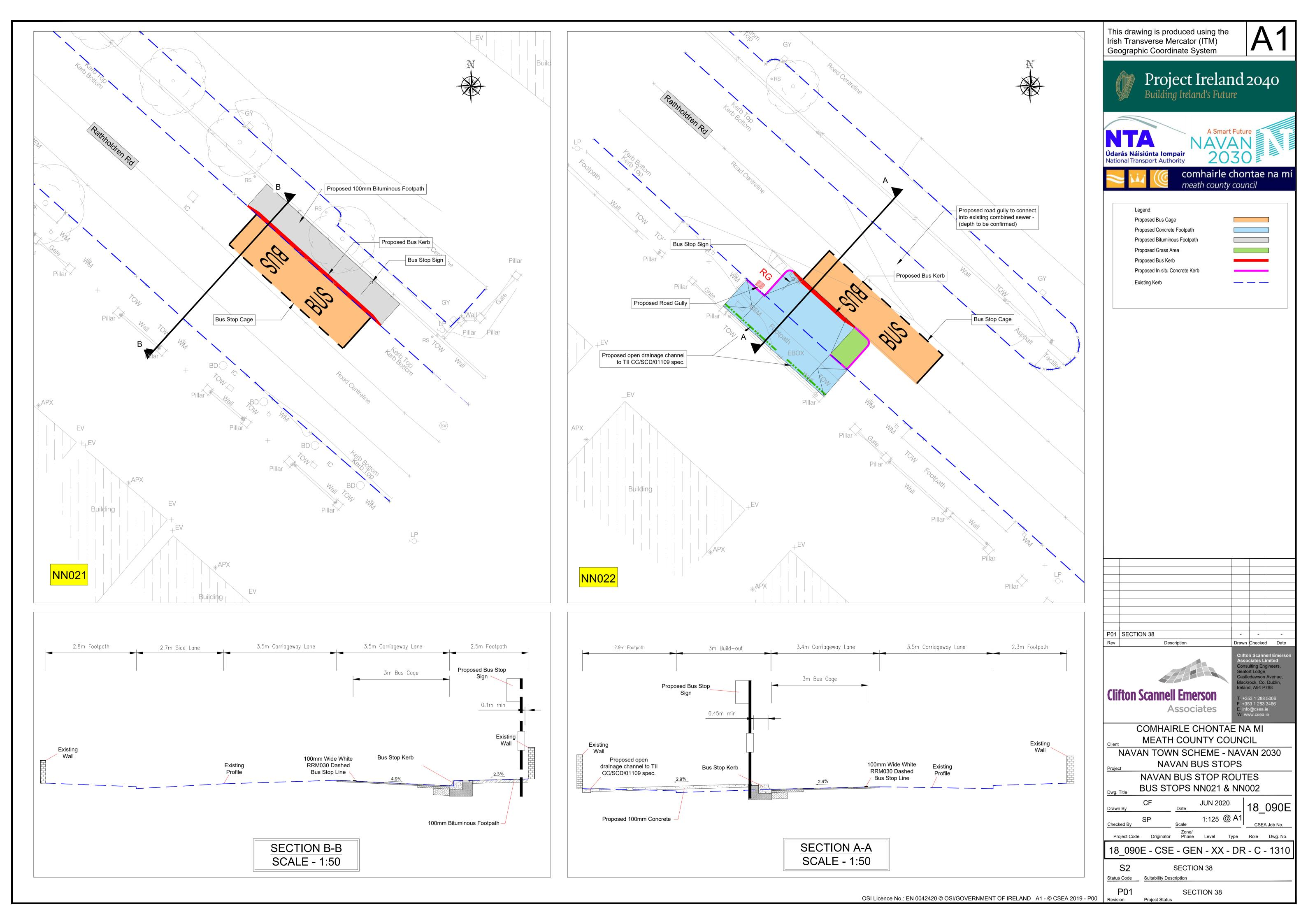


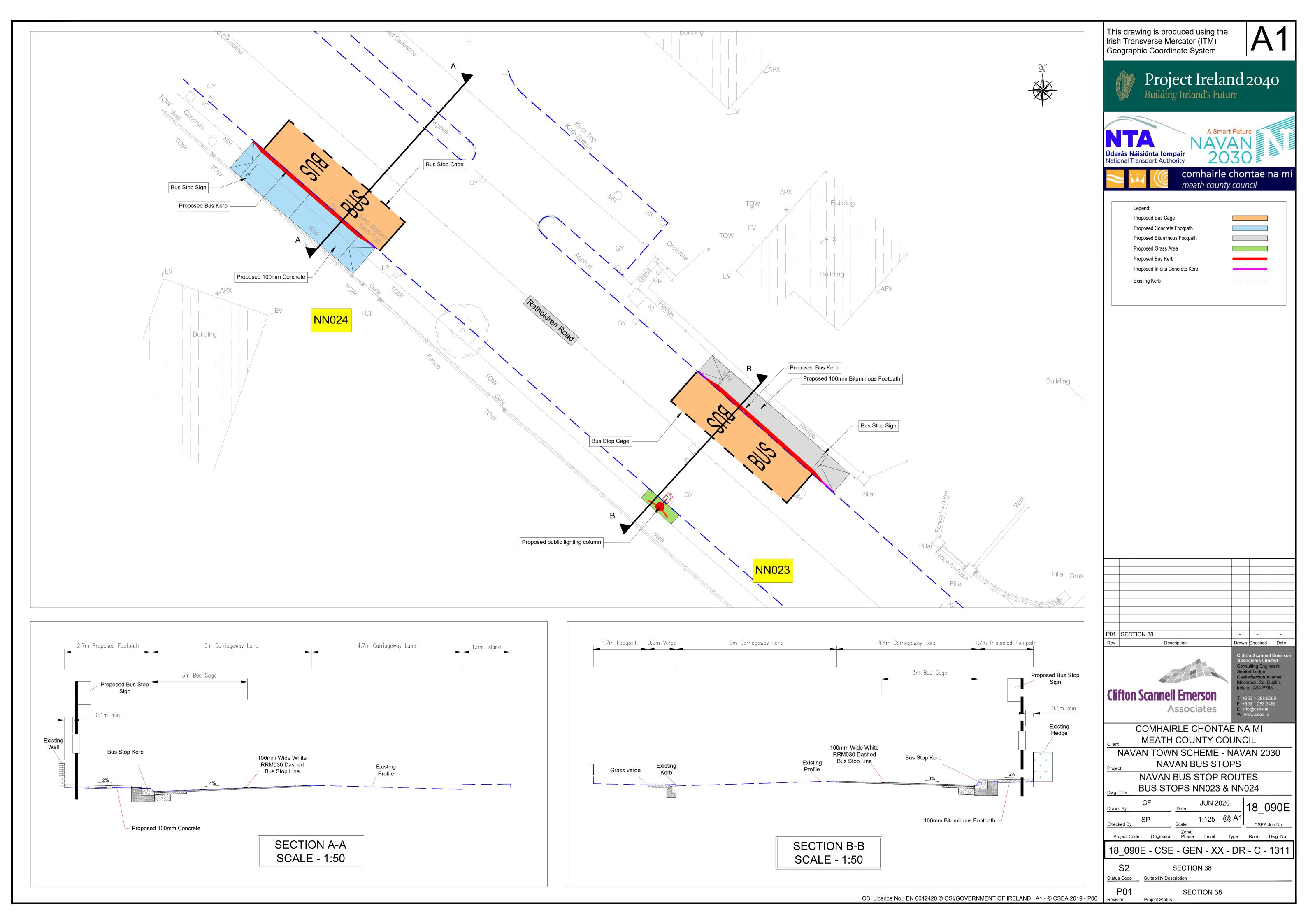


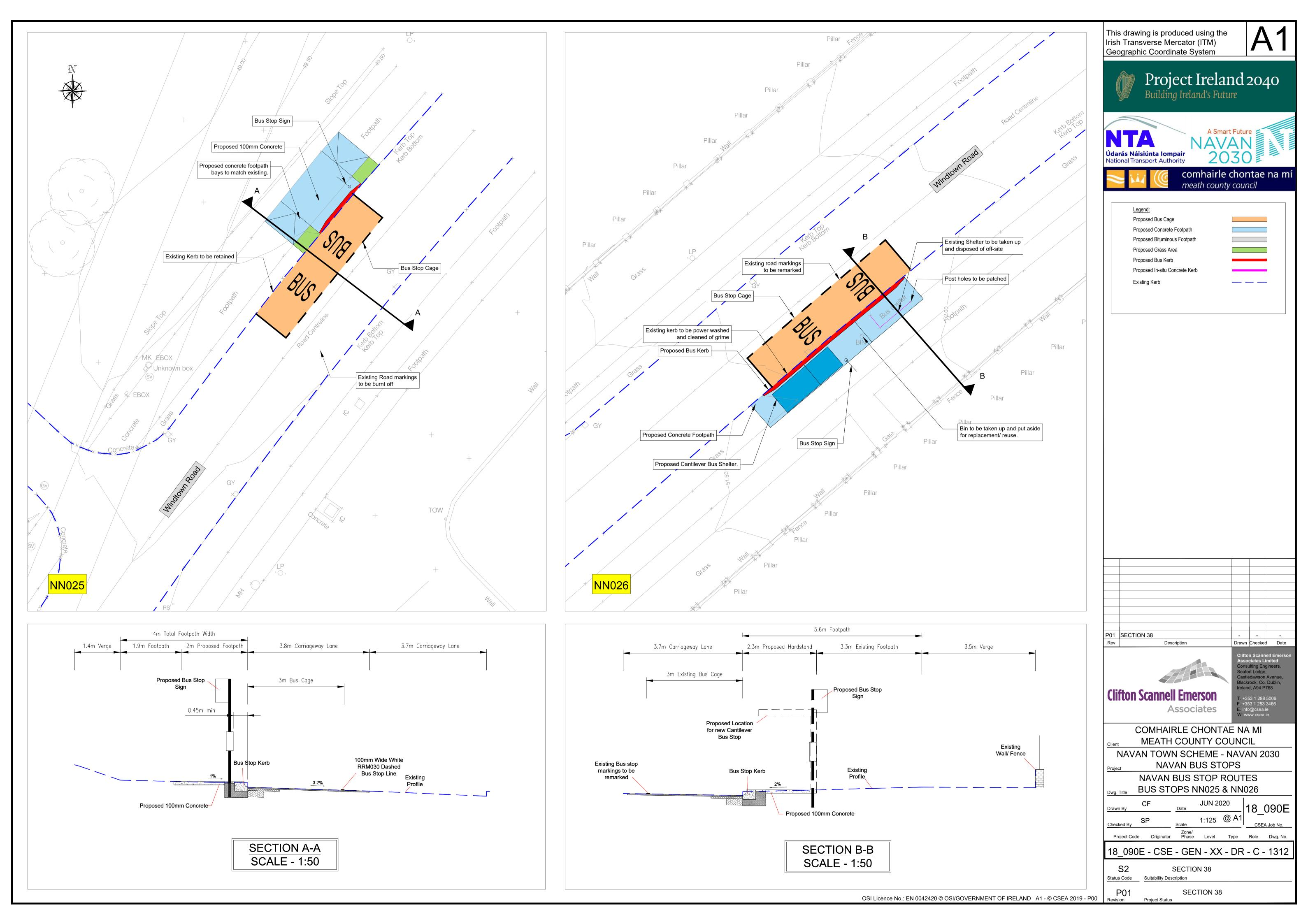


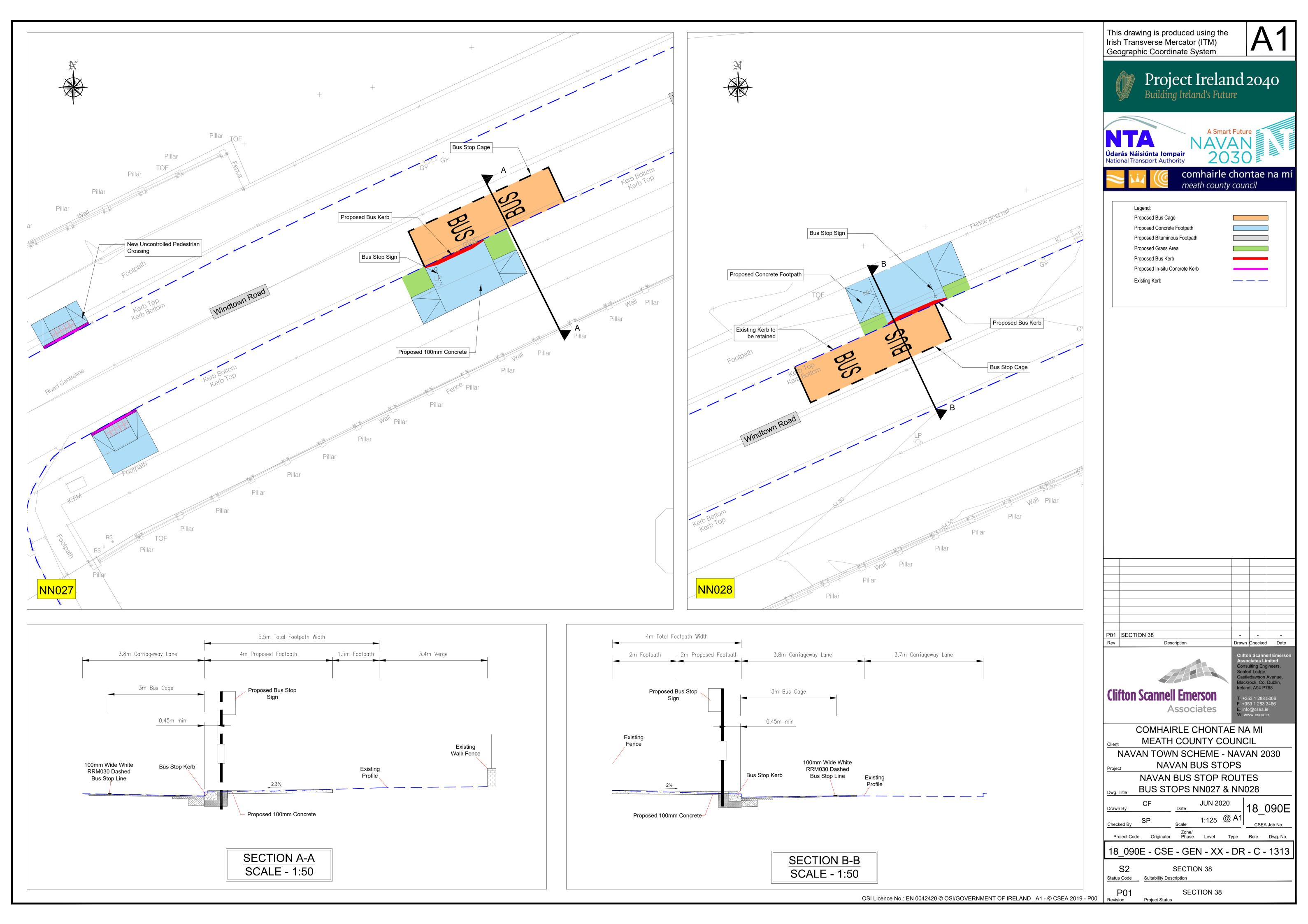


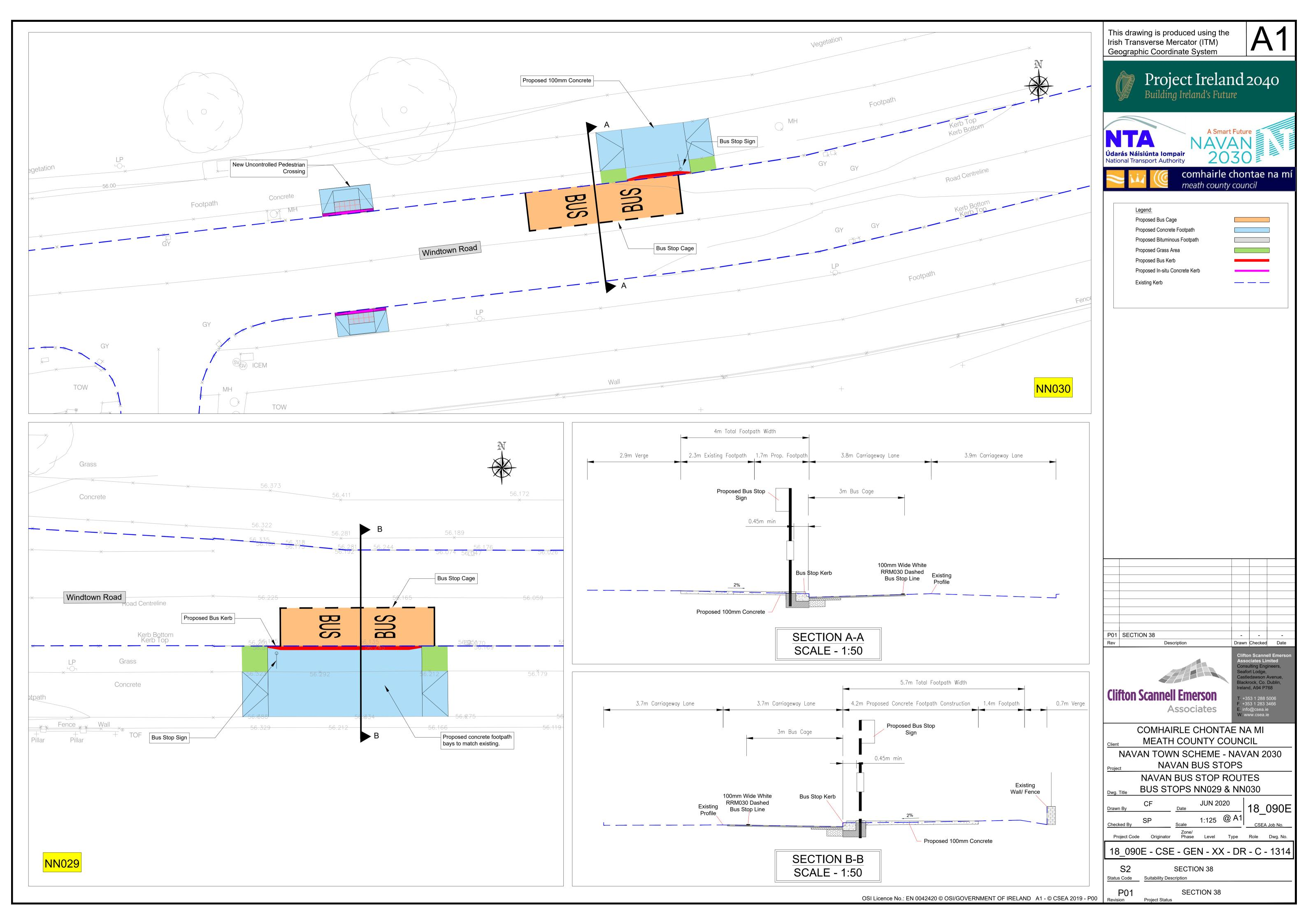


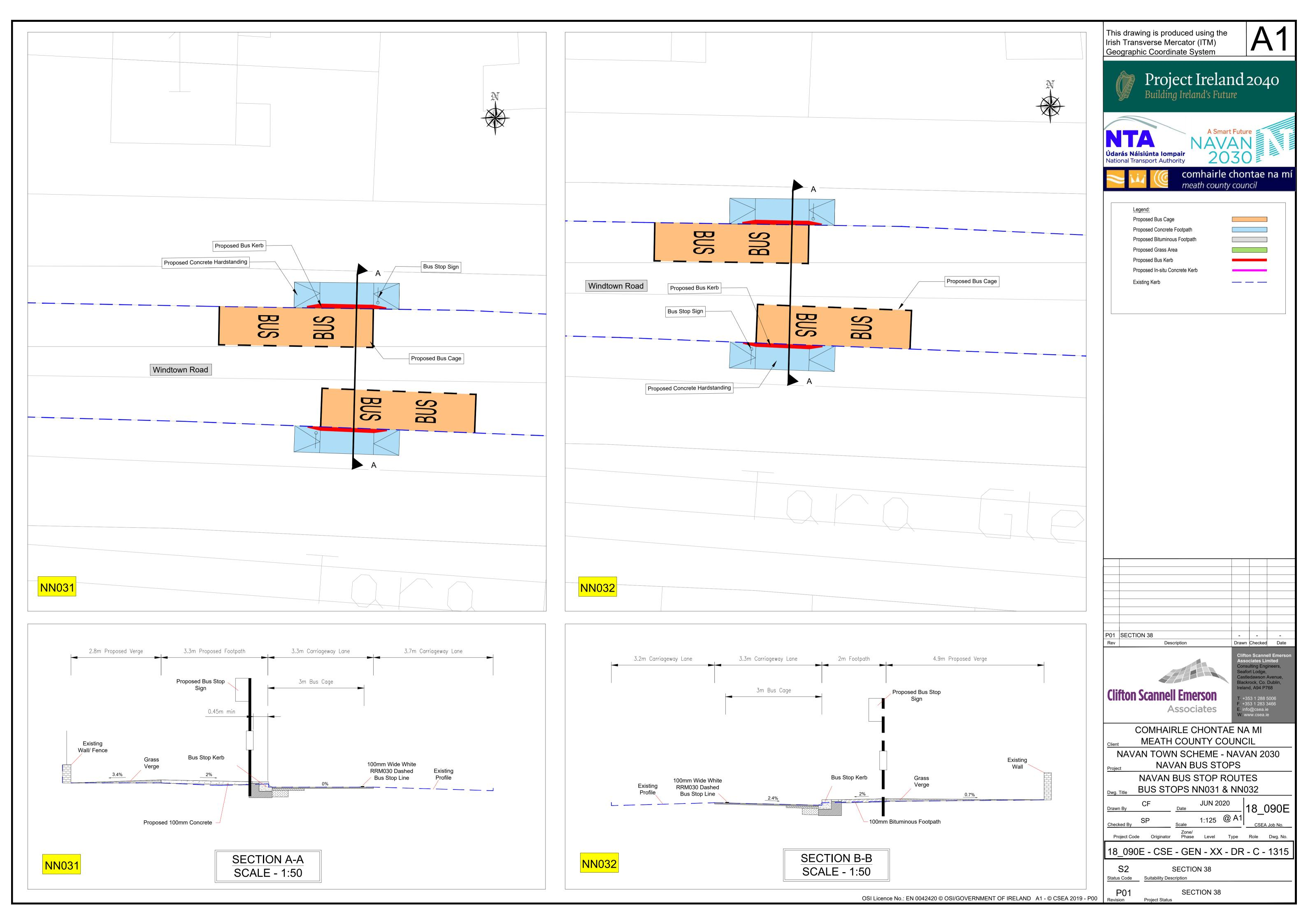


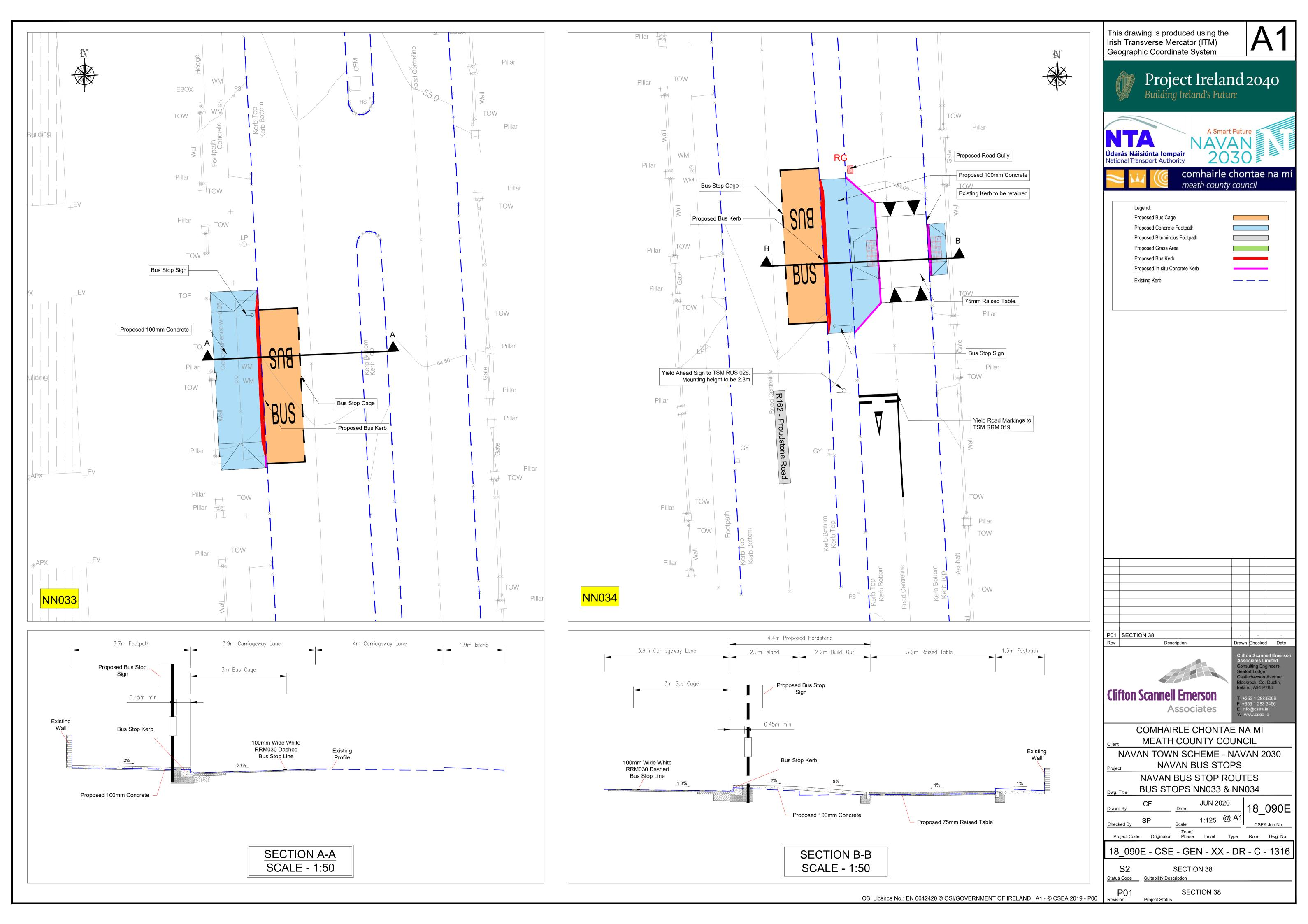


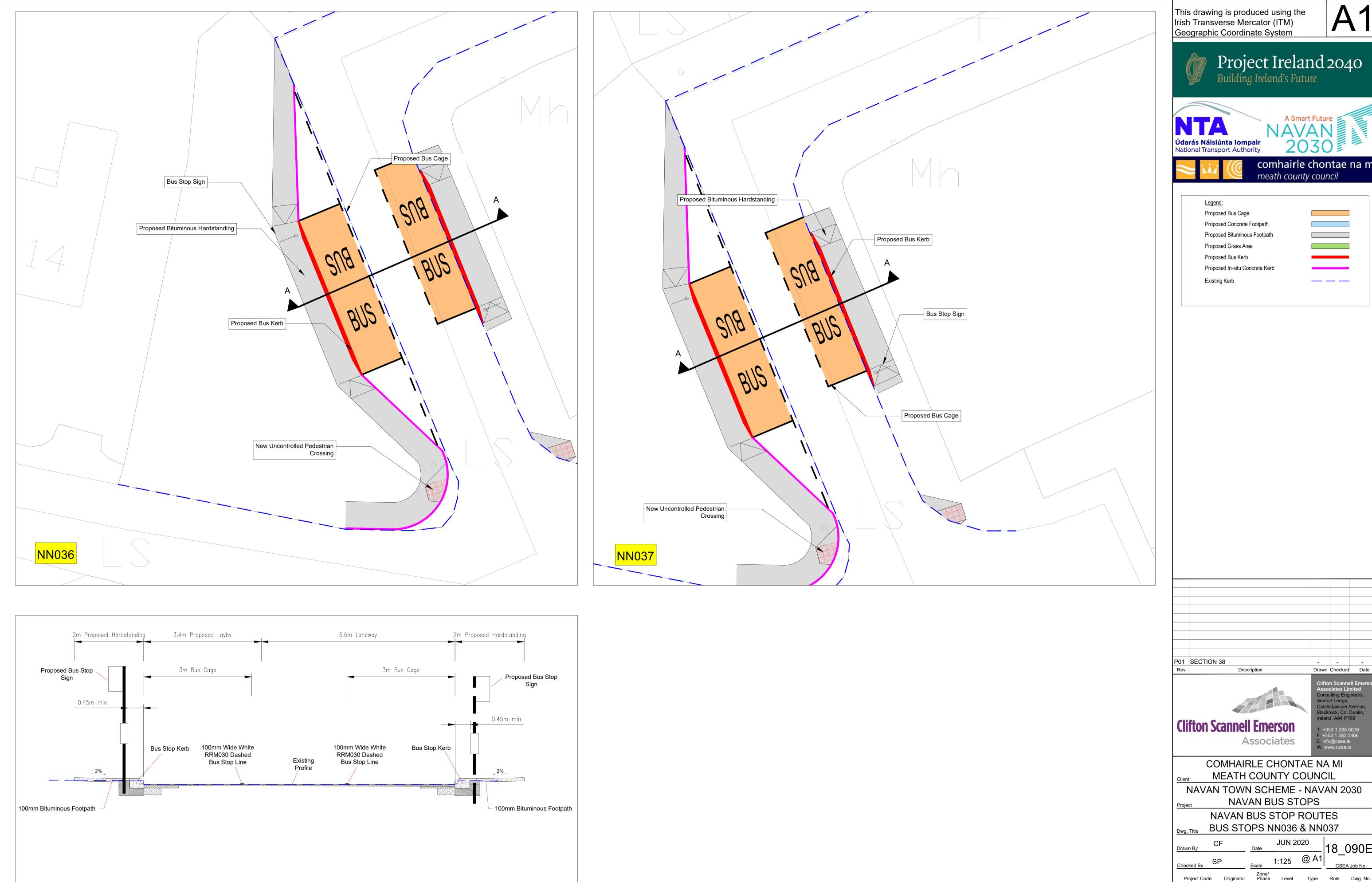












SECTION A-A

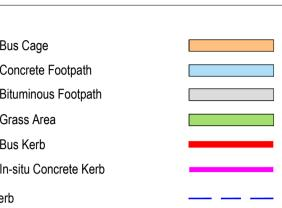
SCALE - 1:50


OSI Licence No.: EN 0042420 © OSI/GOVERNMENT OF IRELAND A1 - © CSEA 2019 - P00 Revision





comhairle chontae na mí meath county council







MEATH COUNTY COUNCIL

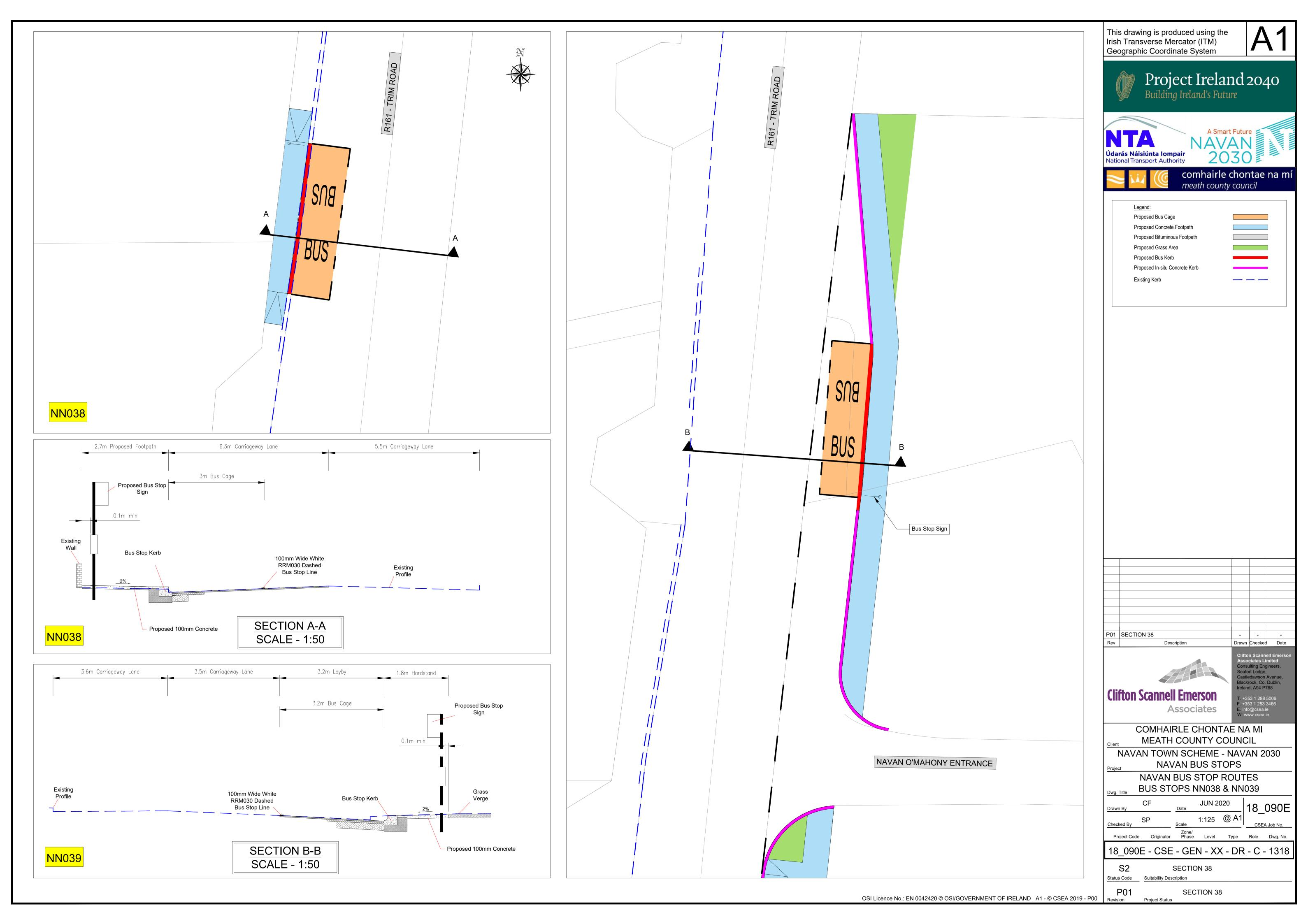
NAVAN BUS STOP ROUTES

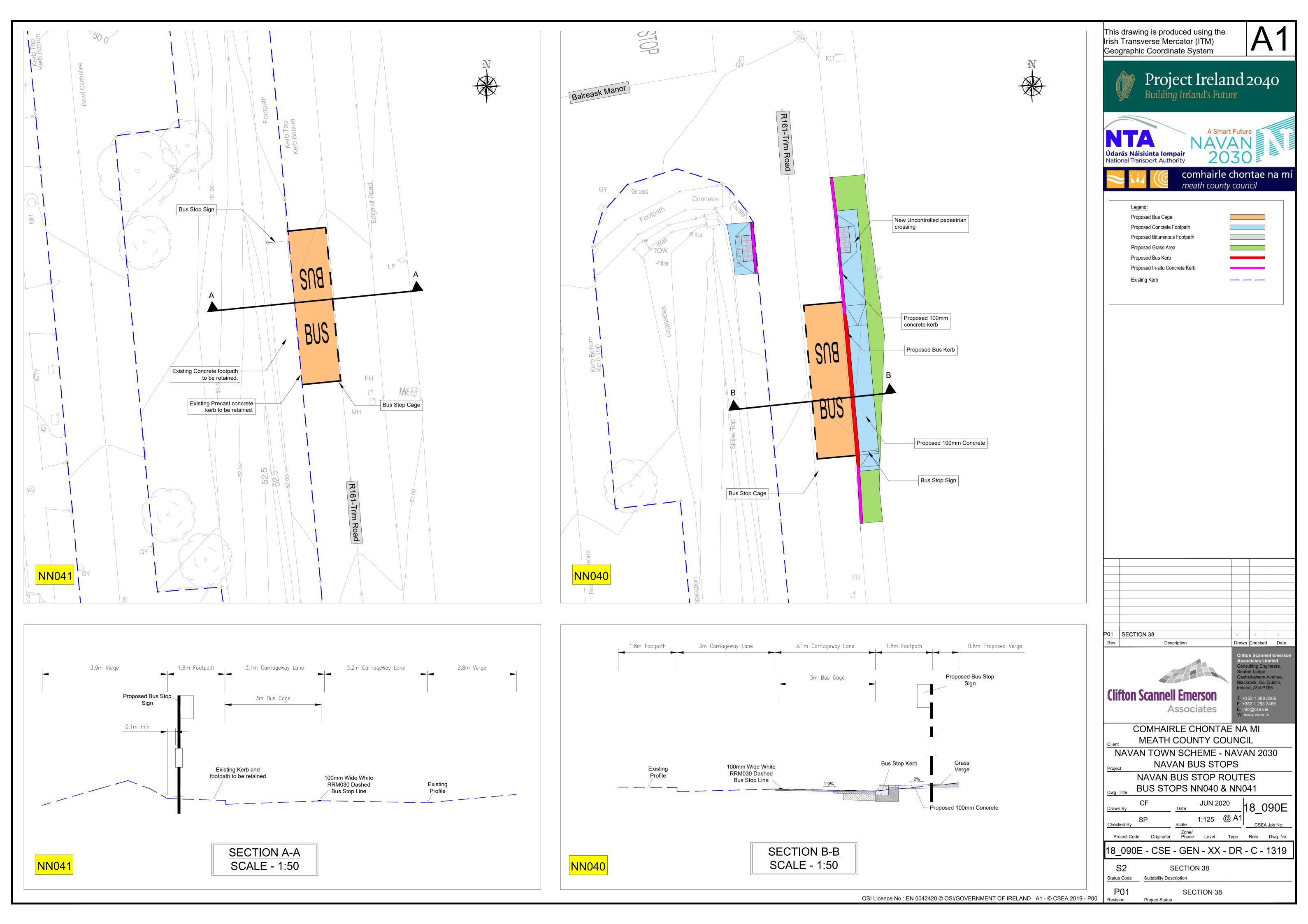
18_090E

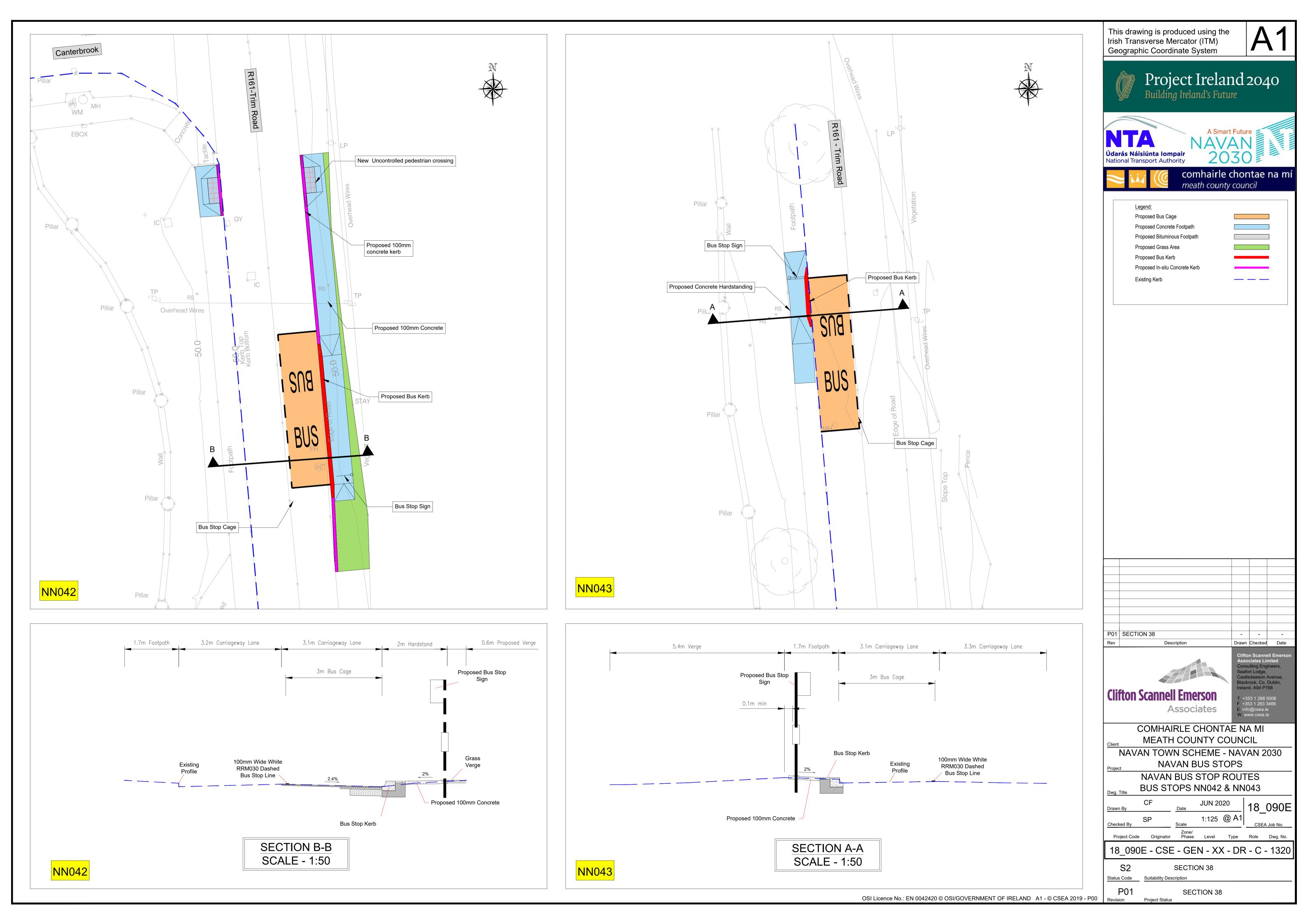
18_090E - CSE - GEN - XX - DR - C - 1317

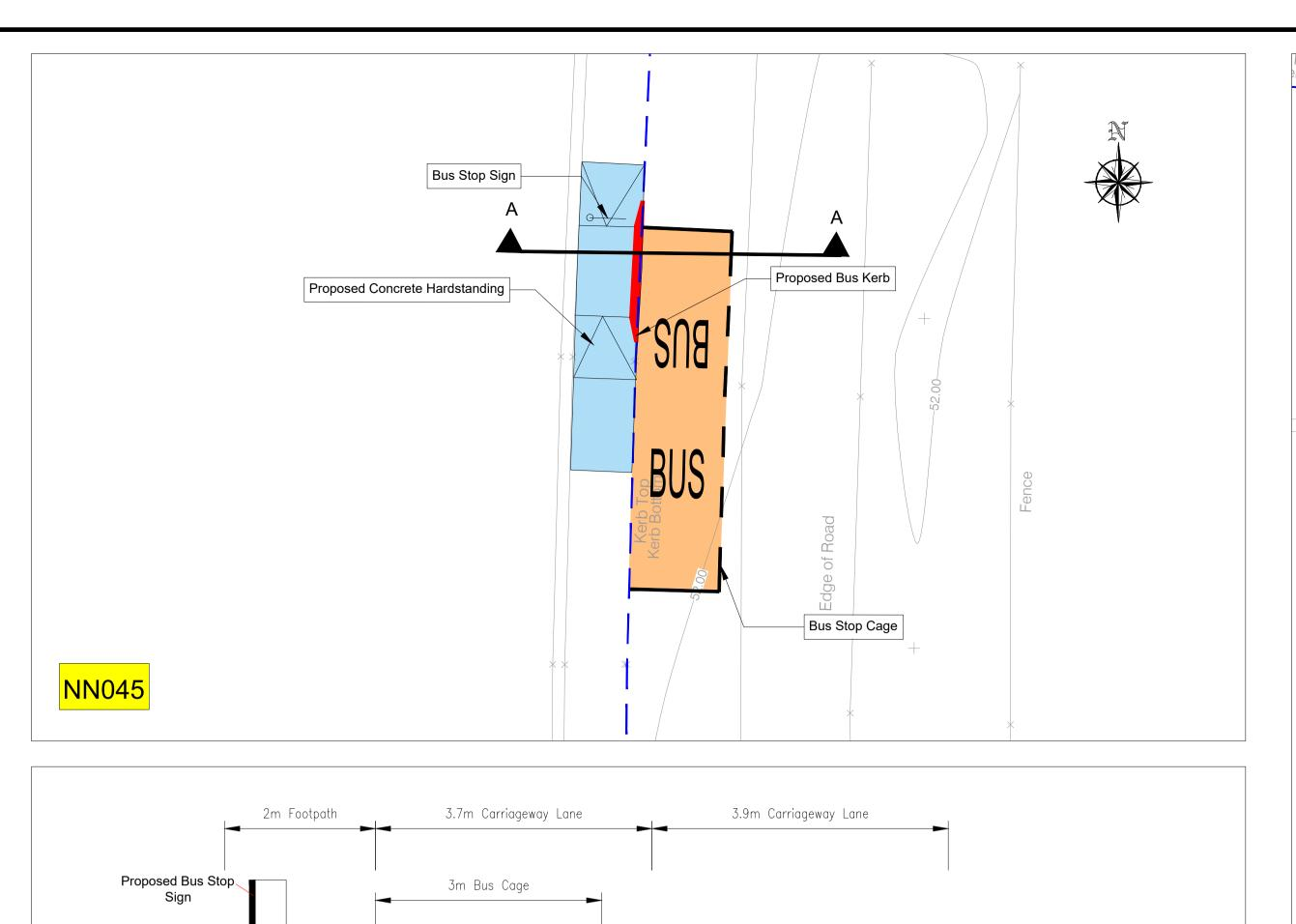
SECTION 38

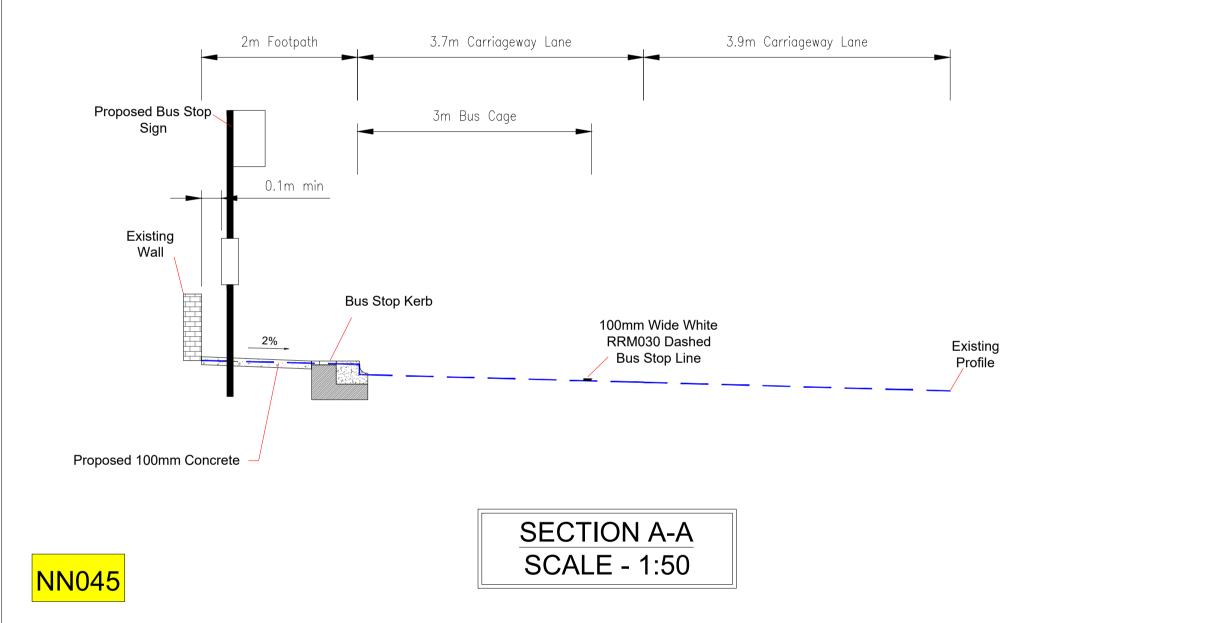
SECTION 38

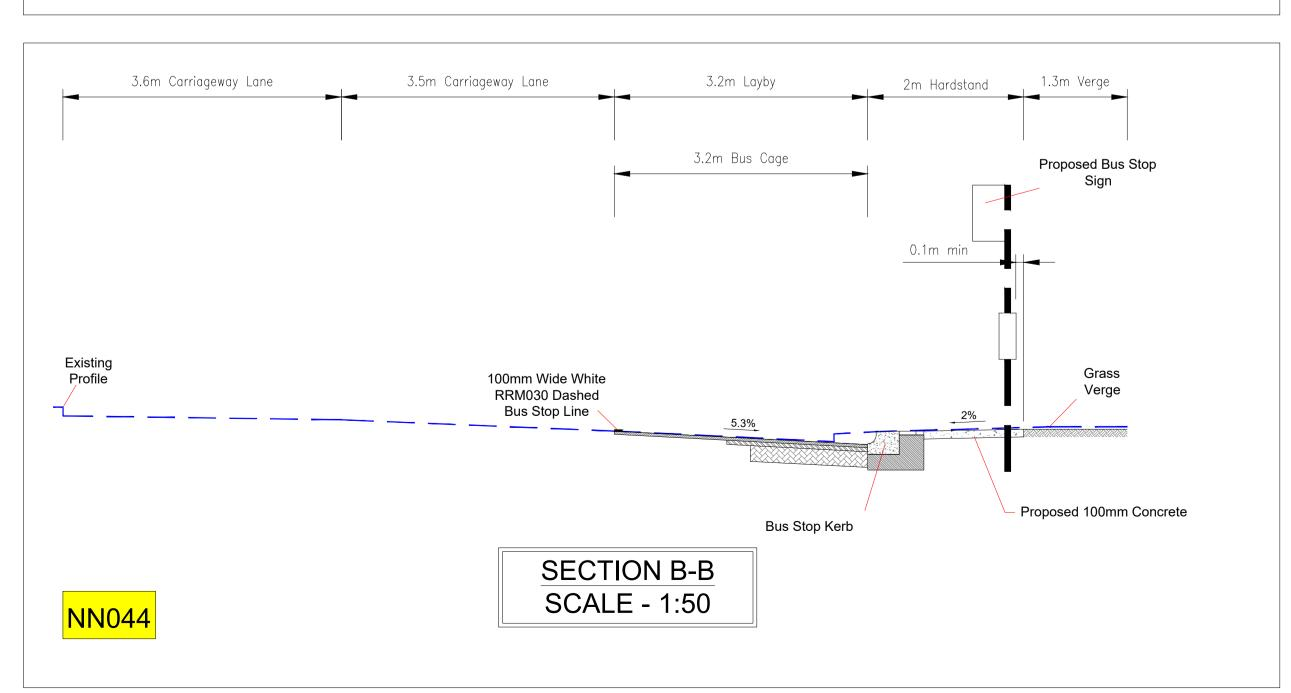


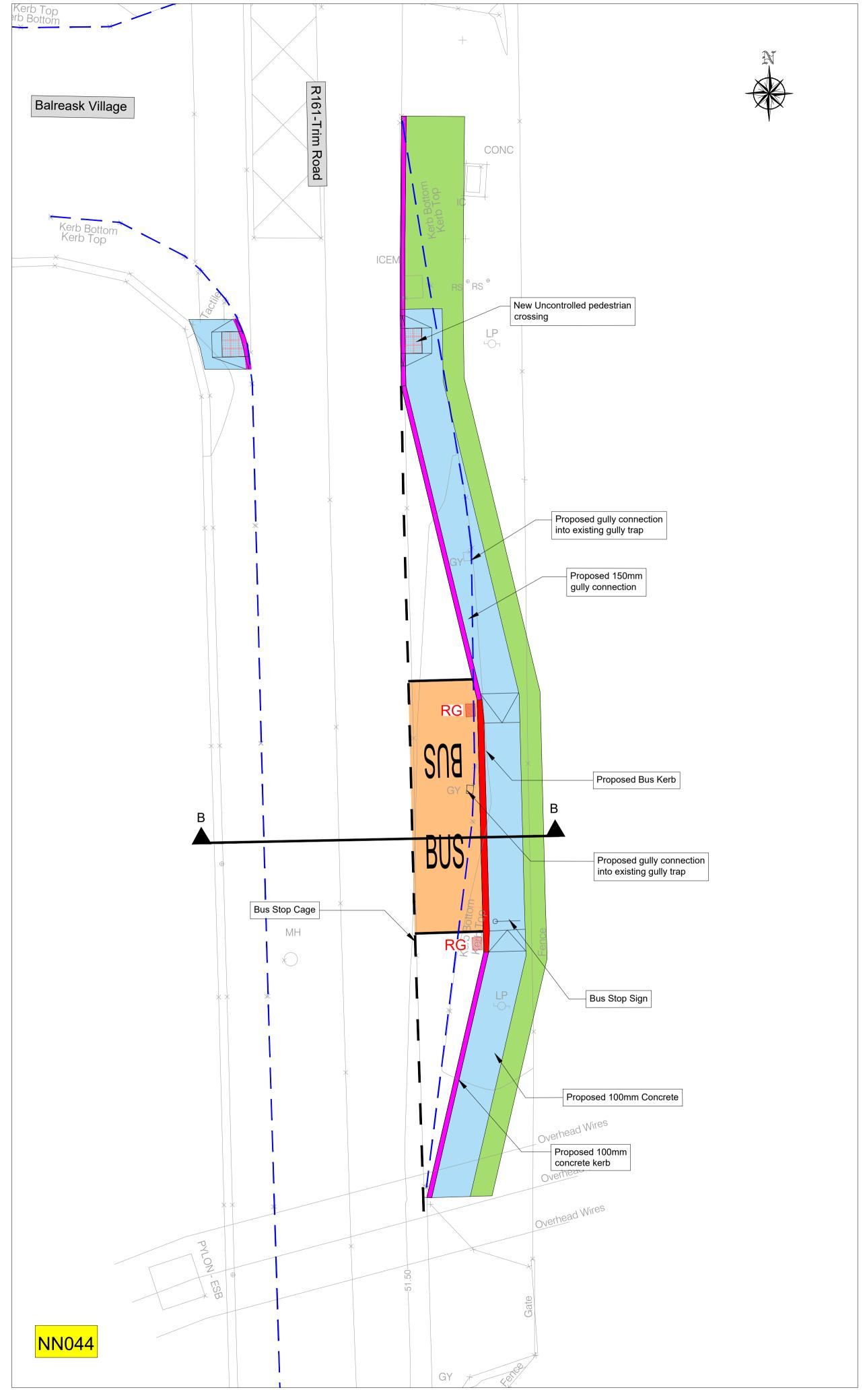












This drawing is produced using the Irish Transverse Mercator (ITM) Geographic Coordinate System Project Ireland 2040
Building Ireland's Future A Smart Future **Údarás Náisiúnta Iompair** National Transport Authority comhairle chontae na mí meath county council Proposed Bus Cage Proposed Concrete Footpath Proposed Bituminous Footpath Proposed Grass Area Proposed Bus Kerb Proposed In-situ Concrete Kerb ____ Existing Kerb P01 SECTION 38 Description Drawn Checked Date Blackrock, Co. Dublin, reland, A94 P768 **Clifton Scannell Emerson** Associates COMHAIRLE CHONTAE NA MI MEATH COUNTY COUNCIL NAVAN TOWN SCHEME - NAVAN 2030

NAVAN BUS STOPS

NAVAN BUS STOP ROUTES BUS STOPS NN044 & NN045

18_090E 1:125 @ A1 Zone/
Project Code Originator Phase Level Type Role Dwg. No.

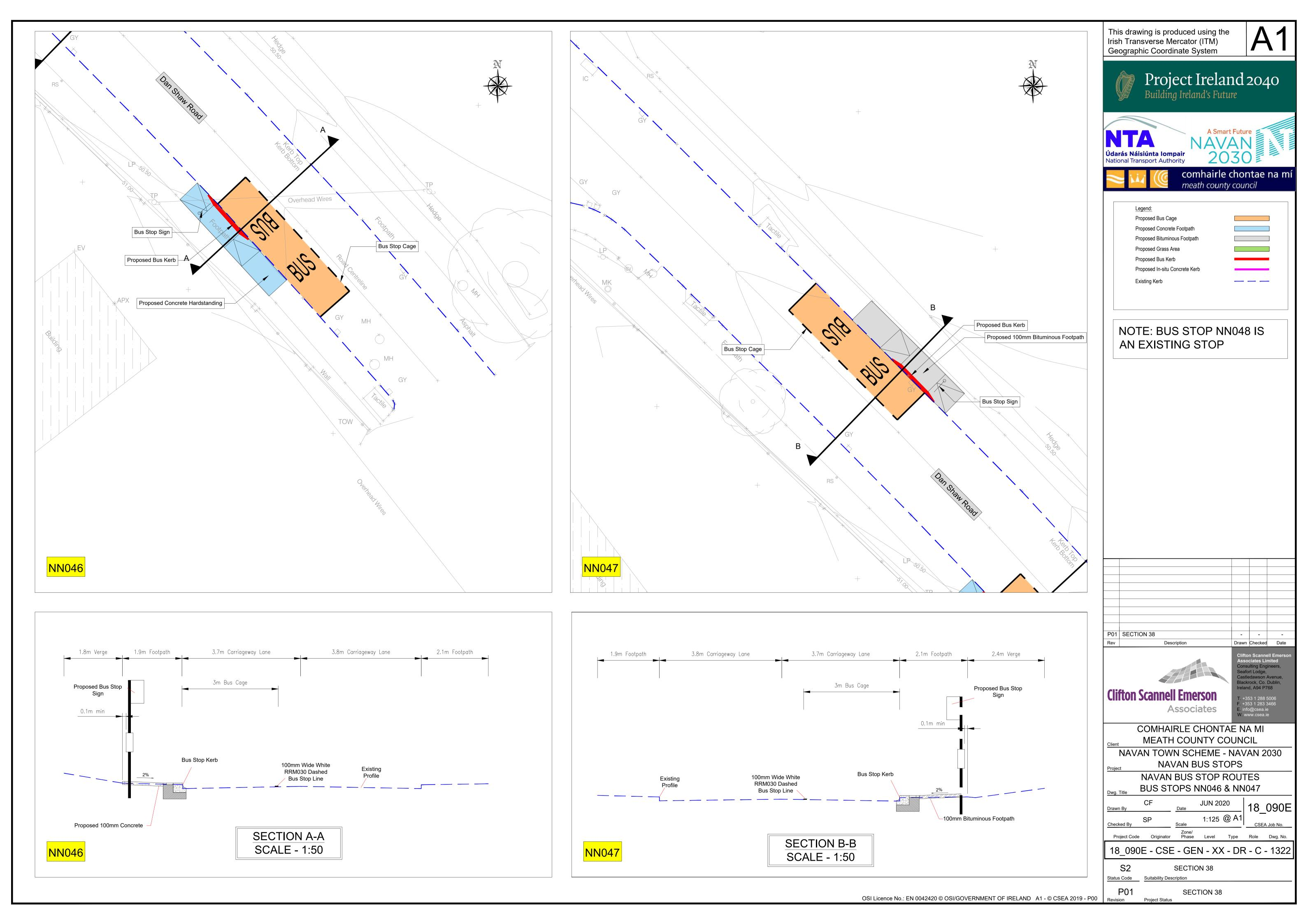
18_090E - CSE - GEN - XX - DR - C - 1321

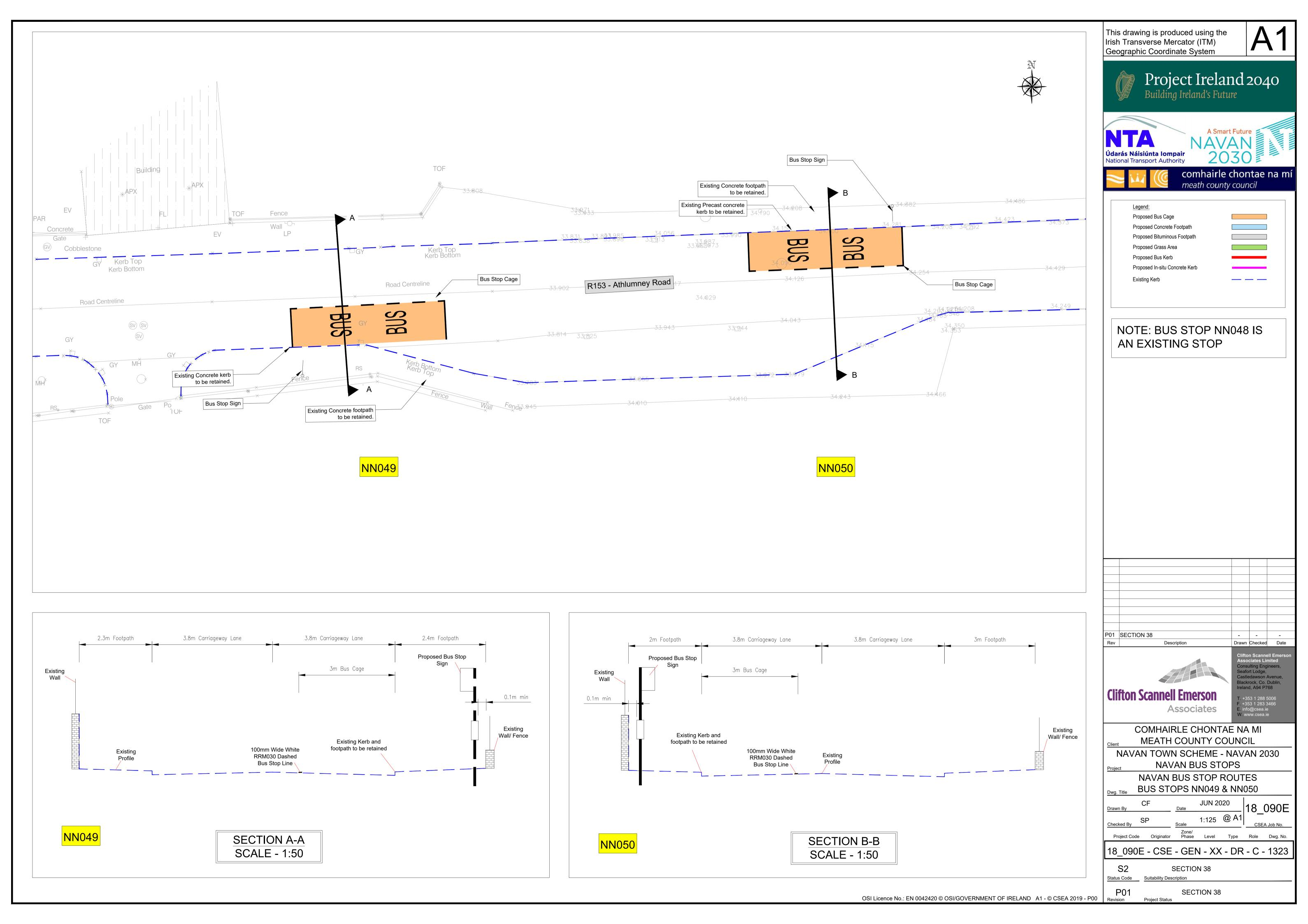
SECTION 38

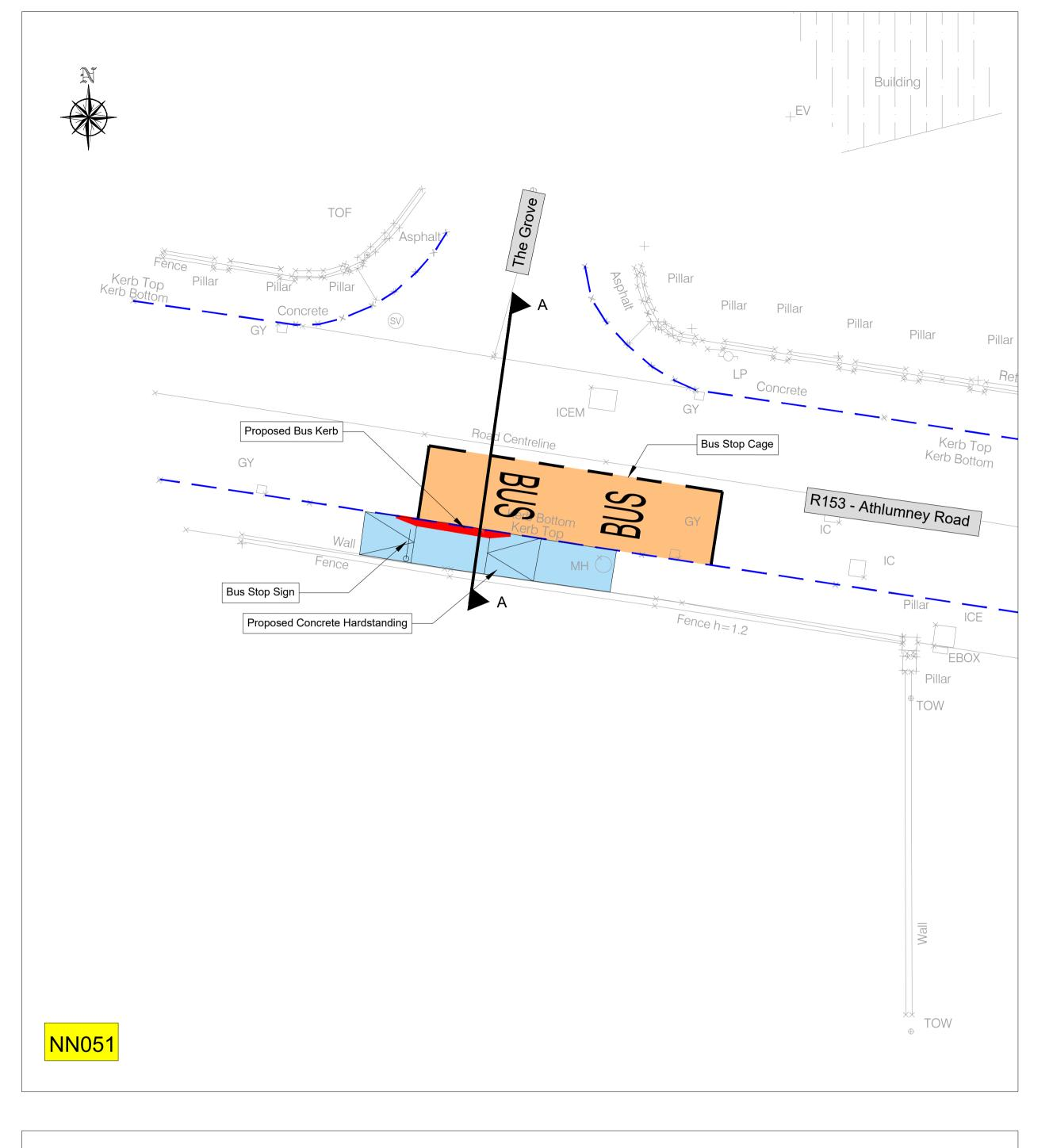
SECTION 38

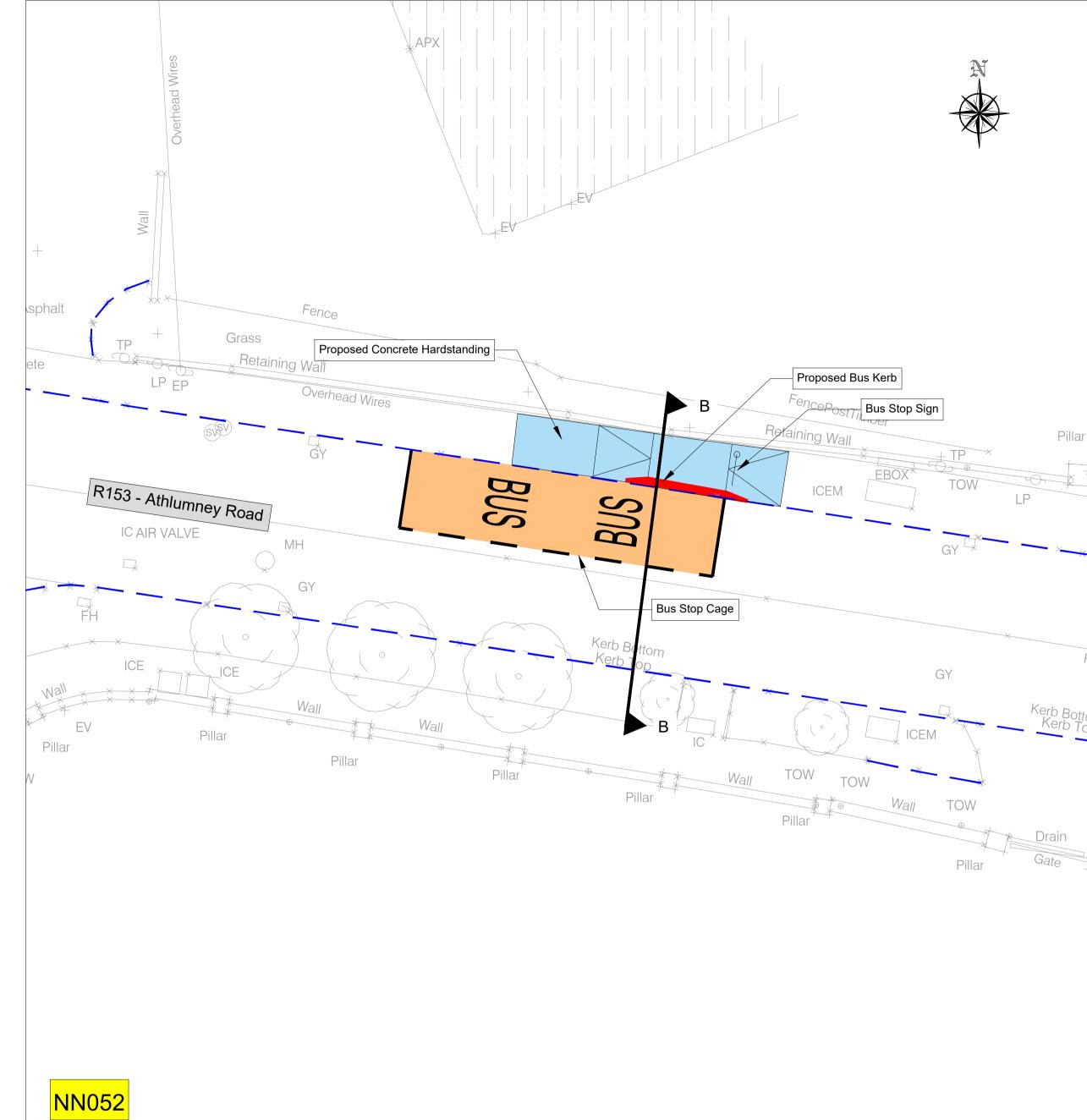
Project Status

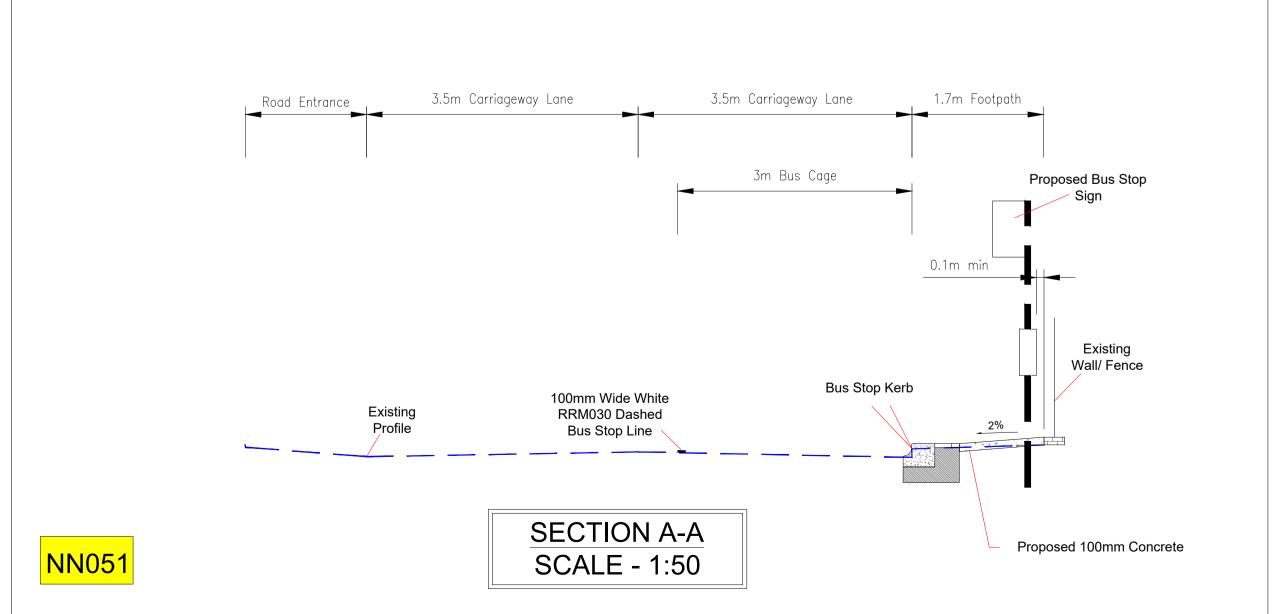
OSI Licence No.: EN 0042420 © OSI/GOVERNMENT OF IRELAND A1 - © CSEA 2019 - P00

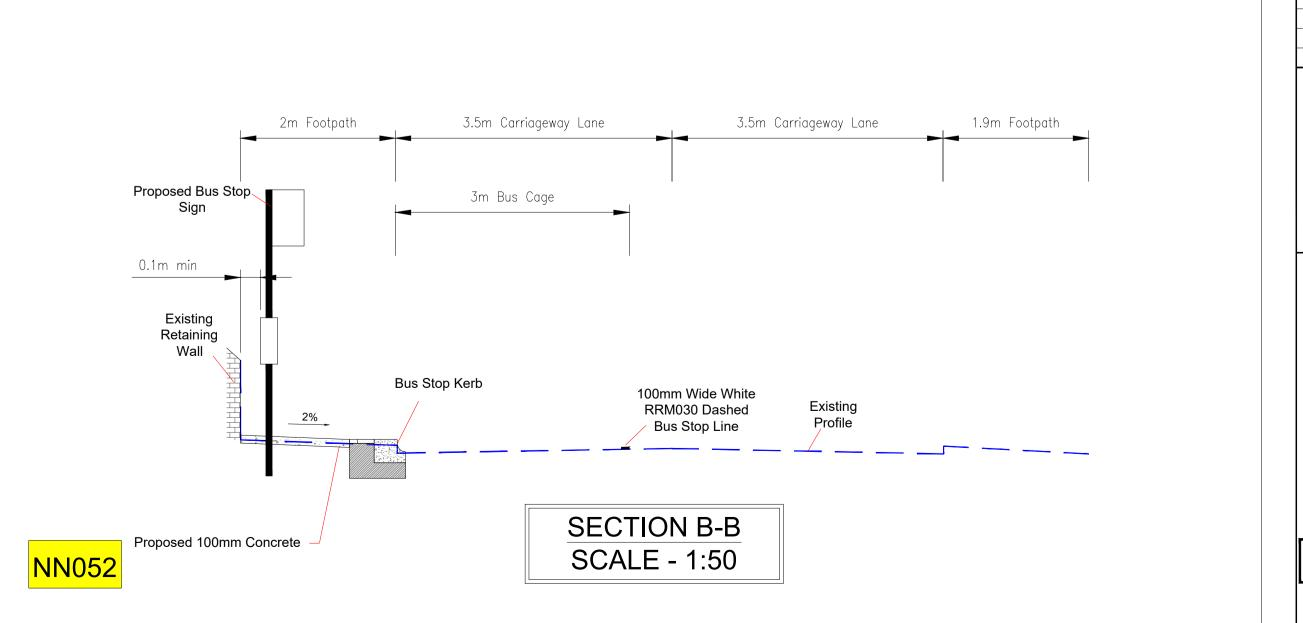












This drawing is produced using the Irish Transverse Mercator (ITM) Geographic Coordinate System Project Ireland 2040
Building Ireland's Future A Smart Future **Údarás Náisiúnta Iompair** National Transport Authority comhairle chontae na mí meath county council Proposed Bus Cage Proposed Bituminous Footpath Proposed Grass Area Proposed Bus Kerb Proposed In-situ Concrete Kerb Existing Kerb P01 SECTION 38 Drawn Checked Date Blackrock, Co. Dublin, reland, A94 P768 **Clifton Scannell Emerson** Associates COMHAIRLE CHONTAE NA MI MEATH COUNTY COUNCIL NAVAN TOWN SCHEME - NAVAN 2030 NAVAN BUS STOPS NAVAN BUS STOP ROUTES BUS STOPS NN051 & NN052

CF Drawn By Date JUN 2020

SP 1:125 @ A1

Checked By Scale CSEA Job No.

Project Code Originator Phase Level Type Role Dwg. No.

18_090E - CSE - GEN - XX - DR - C - 1324 S2 SECTION 38

P01 SECTION 38

OSI Licence No.: EN 0042420 © OSI/GOVERNMENT OF IRELAND A1 - © CSEA 2019 - P00 Revision

